APPENDIX E SELECTED FIGURES FROM THE SIX BASINS STRATEGIC PLAN



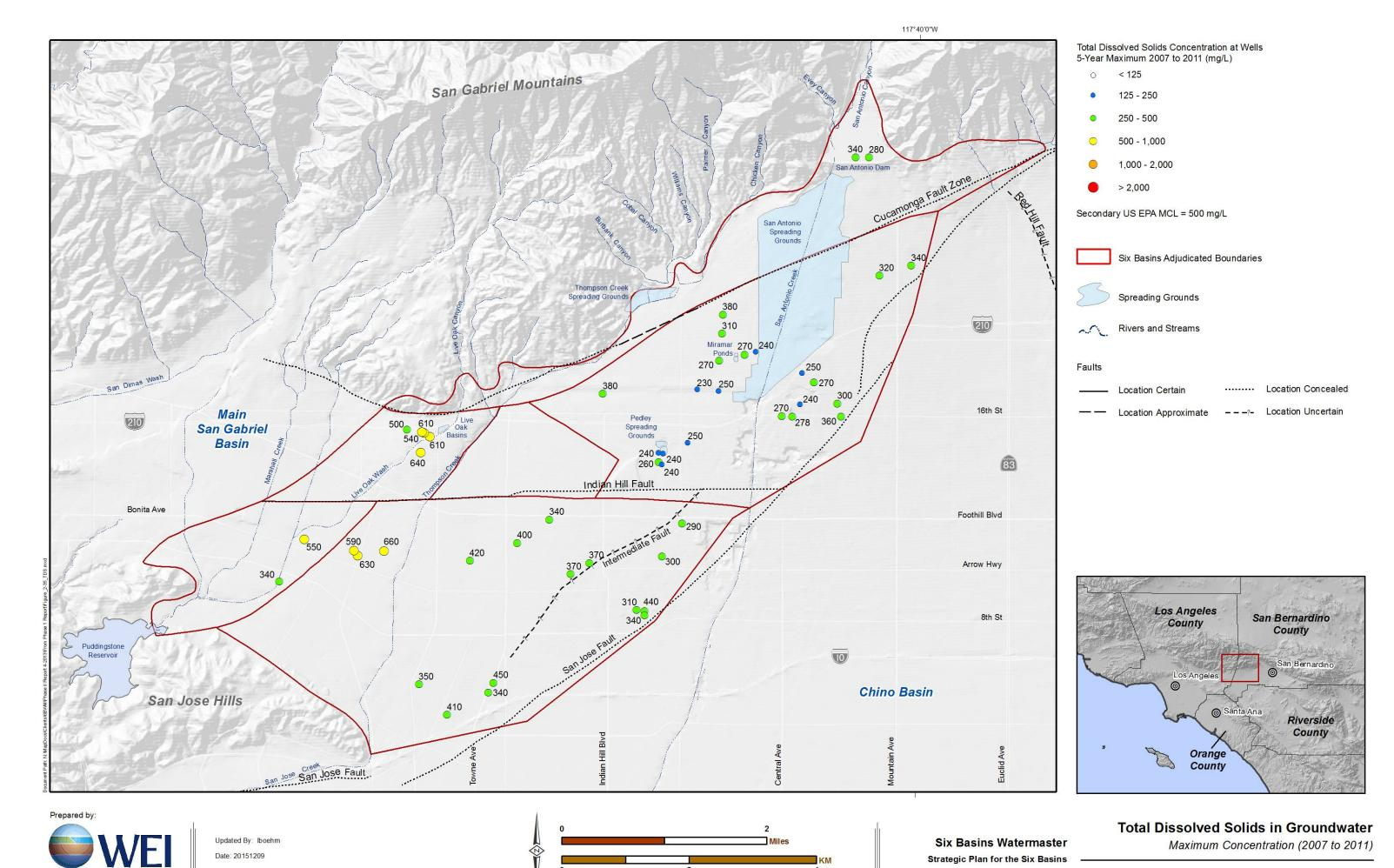
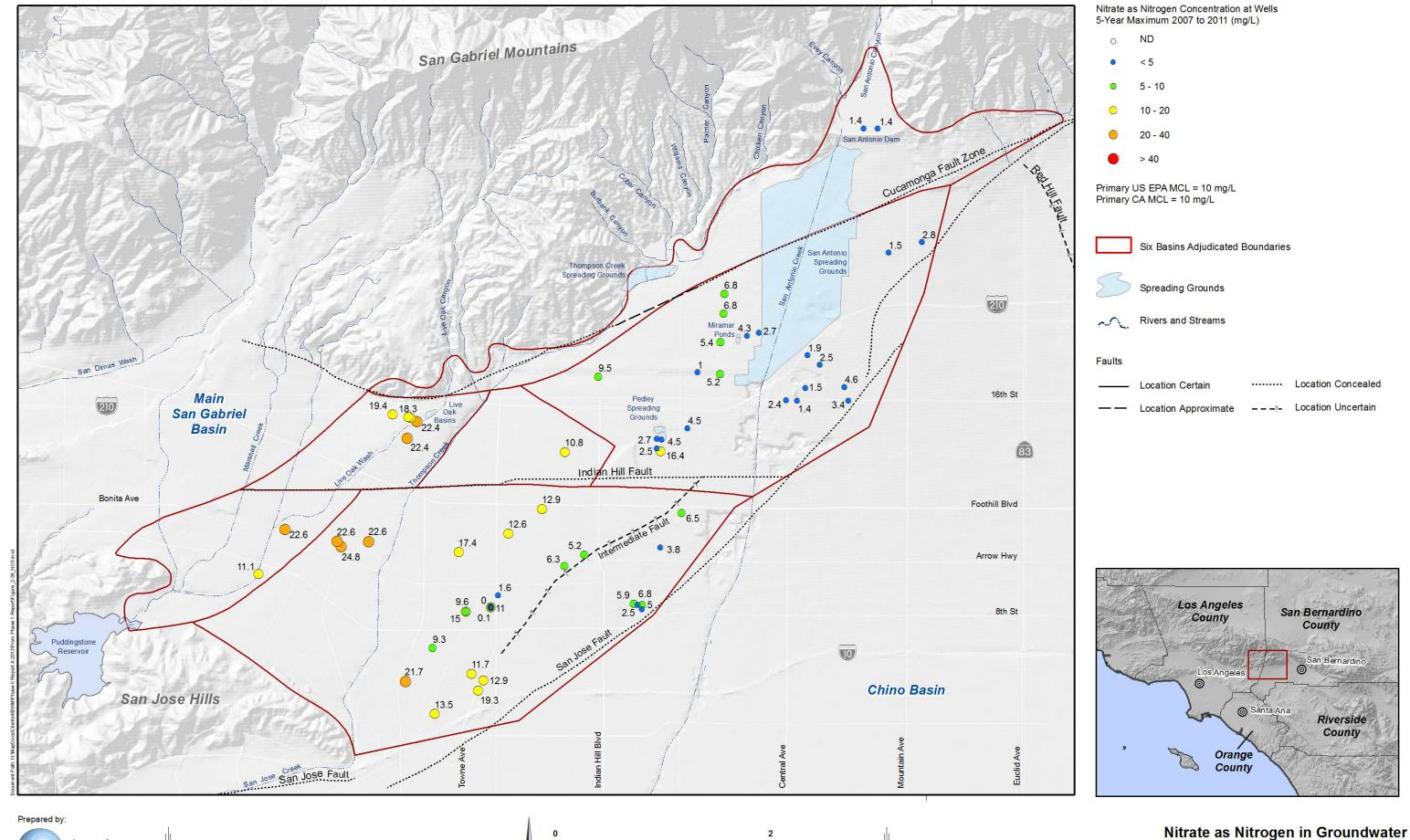


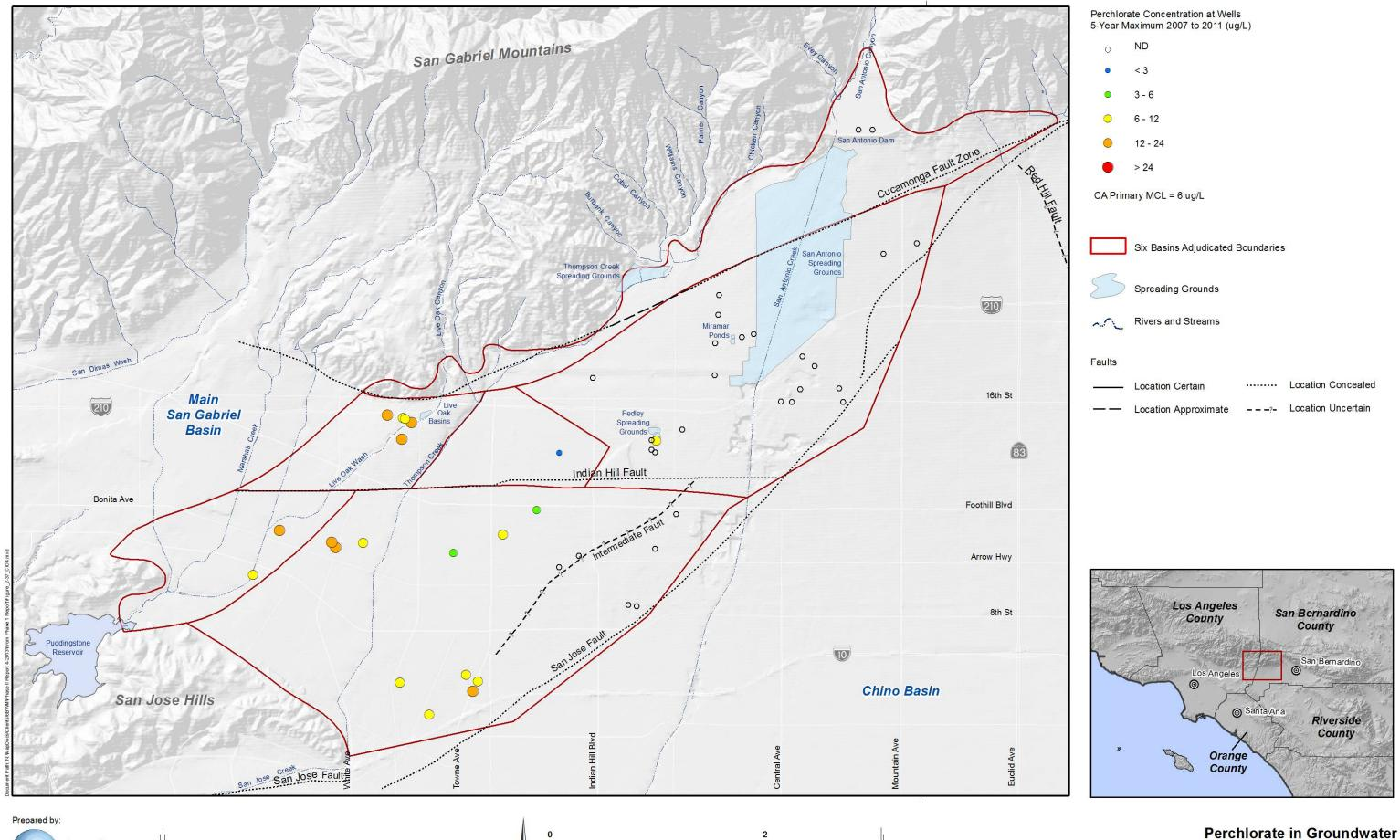
Figure 2-35



Six Basins Figure 2.

117°40'0"W

Maximum Concentration (2007 to 2011)



WILDERMITH ENVIRONMENTAL INC

Updated By: Iboehm

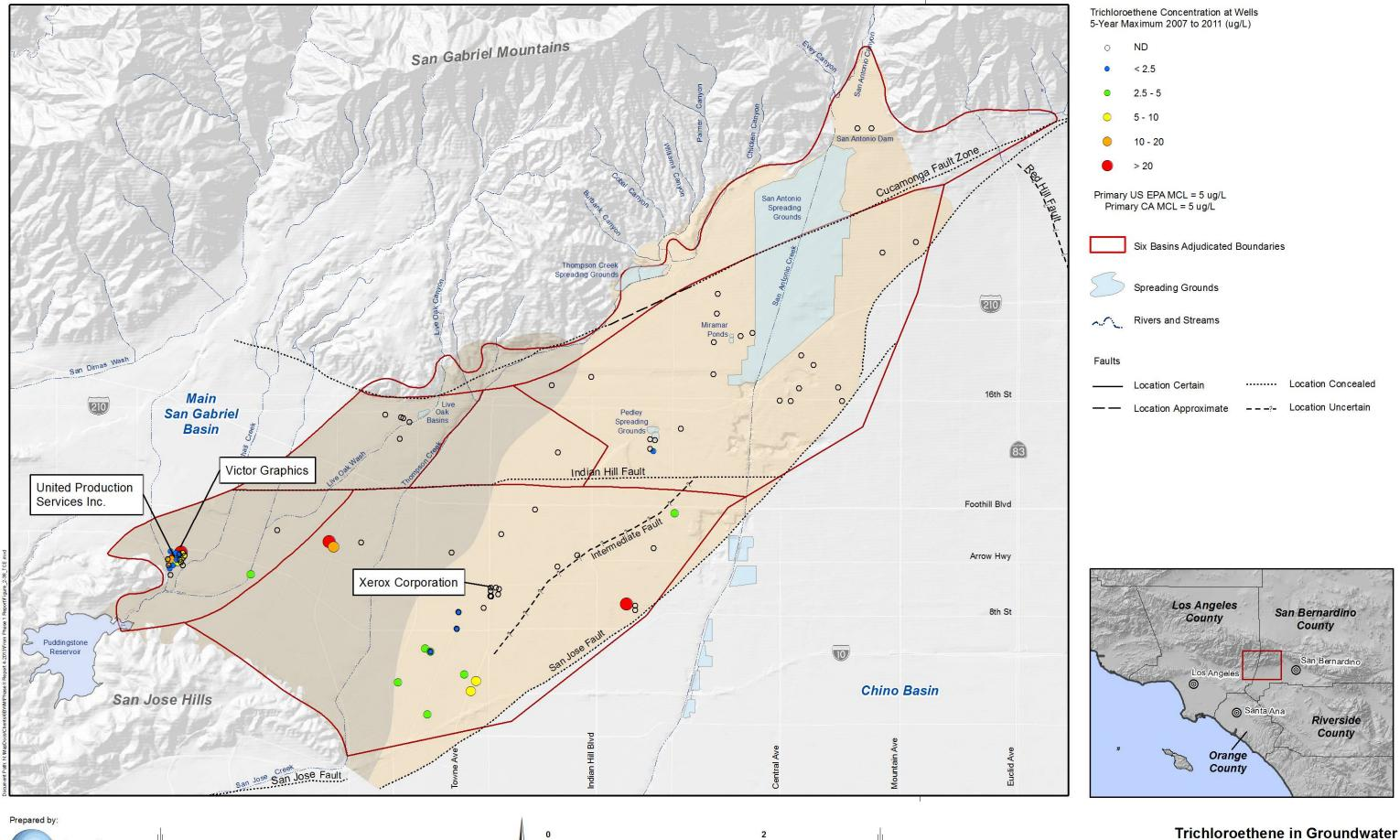
Date: 20151209

0 2 Miles
0 2 KM
0 2 4

Six Basins Watermaster
Strategic Plan for the Six Basins

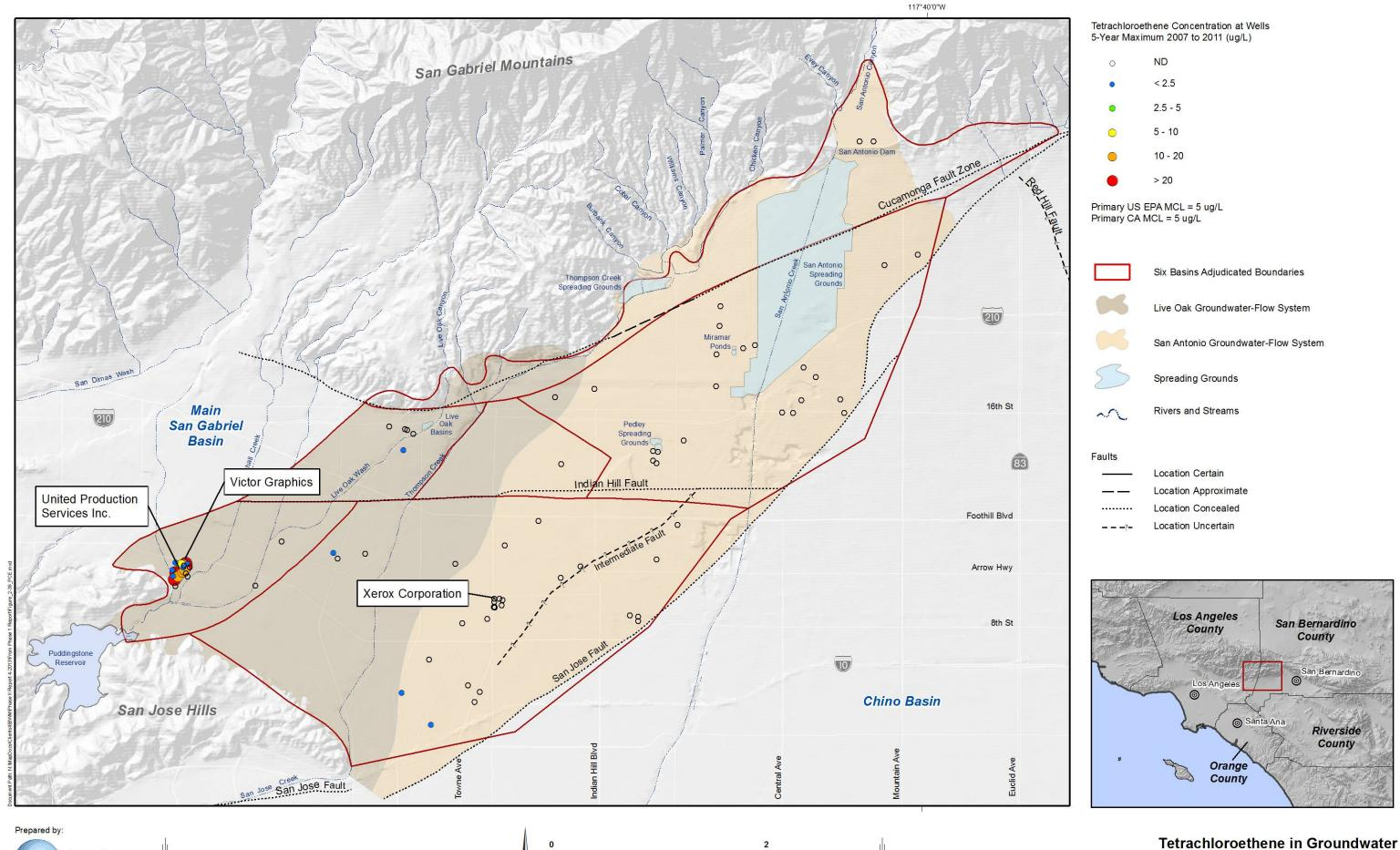
117°40'0"W

Maximum Concentration (2007 to 2011)



Maximum Concentration (2007 to 2011)

117°40'0"W



WILDERMITH ENVIRONMENTAL INC

Updated By: Iboehm

Date: 20151209

0 2 Miles
0 2 4 KM

Six Basins Watermaster Strategic Plan for the Six Basins Maximum Concentration (2007 to 2011)

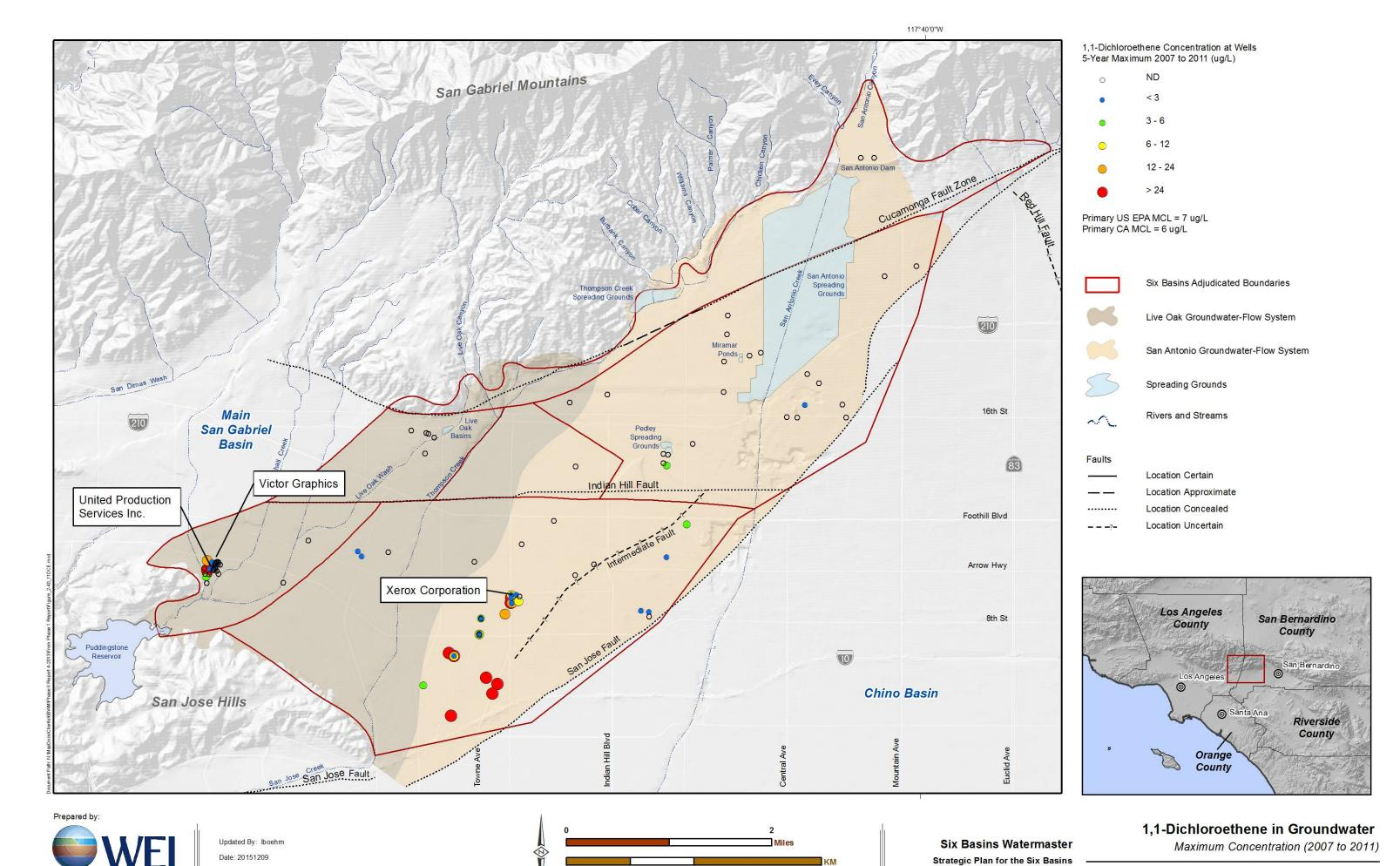


Figure 2-40

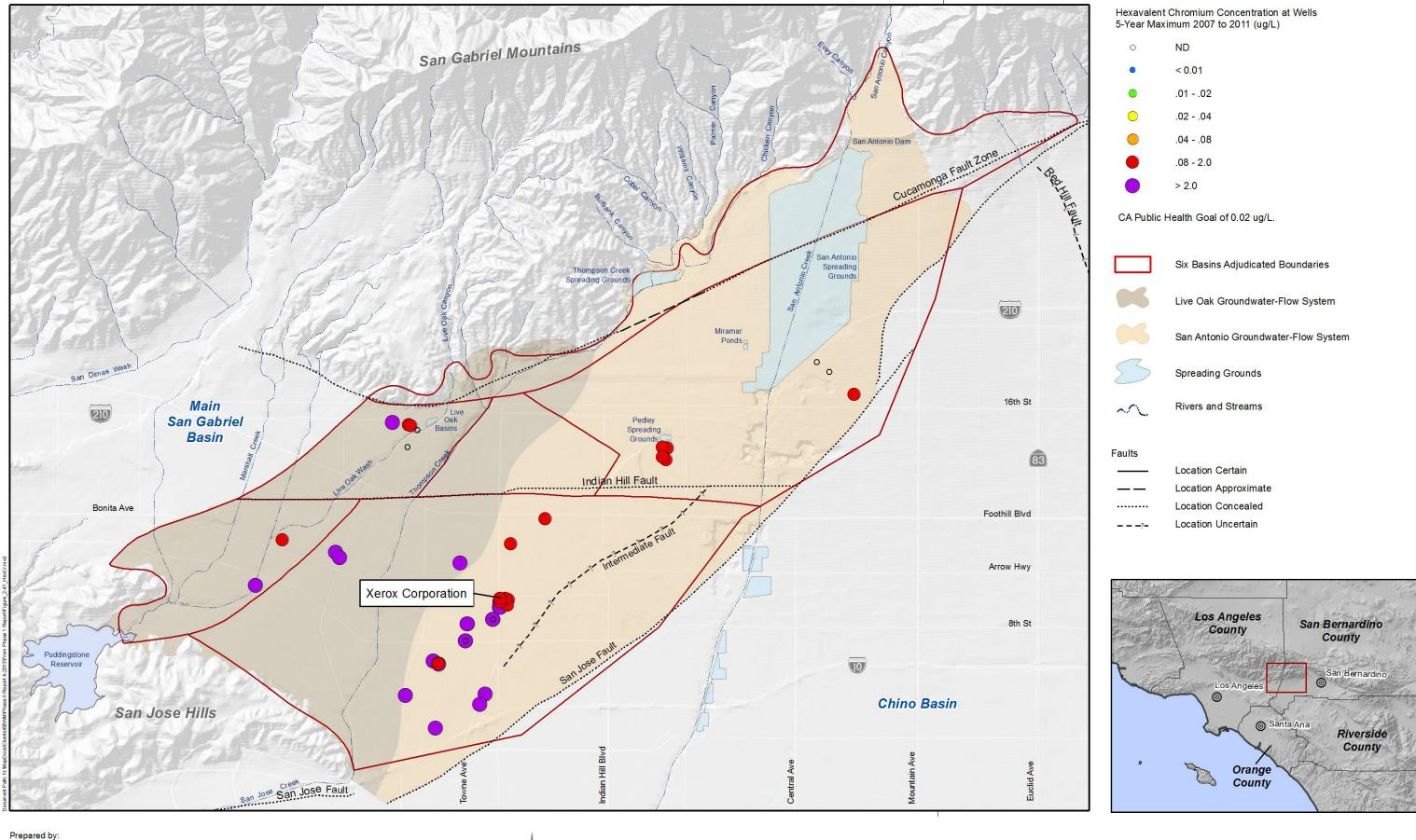


Figure 2-41

Hexavalent Chromium in Groundwater

Maximum Concentration (2007 to 2011)

117°40'0"W